15 STATE ROAD | DARTMOUTH, MA 02747

AVAILABLE 1,422 SF - 2,535 SF











- GLA 81,201 sf
- Center recently renovated
- Located at intersection of Route 6 (State Road / Kempton Street) and Commonwealth Avenue.
- 23,000 vehicles per day along Route 6

AVAILABLE SPACE

- Space 03: 2,535 SF

- Space 04: 1,422 SF

AREA DEMOGRAPHICS

2023 DEMOGRAPHICS	1 MILE	3 MILE	5 MILE
POPULATION	10,138	98,588	143,182
MEDIAN HH INC	\$80,692	\$61,713	\$70,233
AVERAGE HH INC	\$105,282	\$82,029	\$92,553



www.CharterRealty.com



FOR MORE INFORMATION CONTACT:

15 STATE ROAD | DARTMOUTH, MA 02747





CHARTER REALTY

Information contained in this document has been reviewed and approved by Charter Realty; however, errors sometimes occur. Charter disclaims any warranty of any kind, expressed or implied, as to any matter whatsoever relating to this service. In no event shall Charter be liable for any indirect, special, incidental or consequential damages arising out of any use of or reliance on any content or materials contained herein.

15 STATE ROAD | DARTMOUTH, MA 02747

TRADE AREA DEMOGRAPHICS

1 MILE RADIUS:



Total Population: 10,138

Households: 4,206

Daytime Population: 6,836

Median Age: 44.7



Average Household Income: \$105,282

Median Household Income: \$80,692

3 MILE RADIUS:



Total Population: 98,588

Households: 40,062

Daytime Population: 72,372

Median Age: 37.8



Average Household Income: \$82,029

Median Household Income: \$61,713

5 MILE RADIUS:



Total Population: 143,182

Households: 58,538

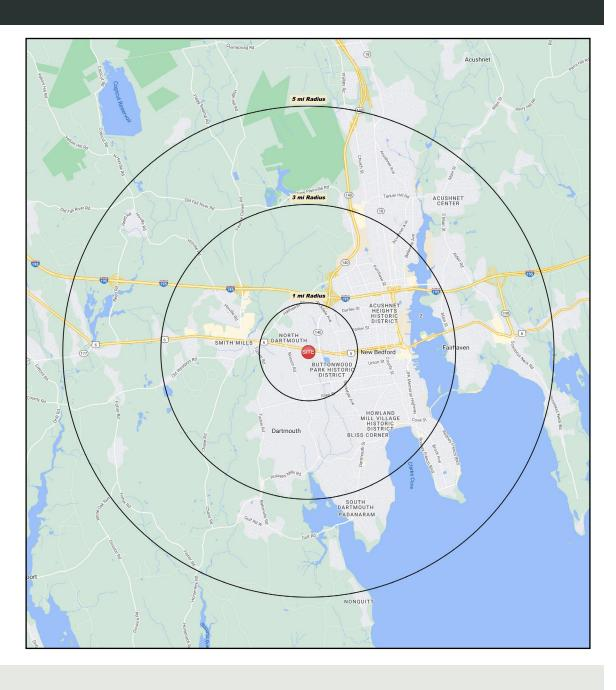
Daytime Population: 106,795

Median Age: 39.5

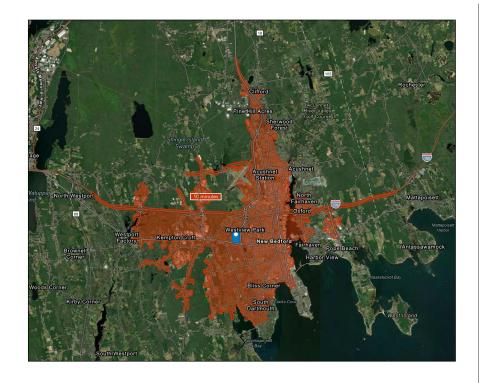


Average Household Income: \$92,553

Median Household Income: \$70,233







TOTAL RETAIL SALES

Includes F&B

EDUCATION

Bachelor's Degree or Higher



\$796,154,137

21%

OWNER OCCUPIED HOME VALUE

Average



\$396,898

KEY FACTS

113,887

Population

\$52,417

Median Household Income

38.9

Median Age

99,937

Daytime Population

TAPESTRY SEGMENTS

Front Porches

11.899 Households

Socioeconomic Traits

Composed of a blue-collar workforce with a strong labor force participation rate.

Household Types

Young families w/ children, single parent families. singles living alone.

Typical Housing

Single Family; Multi-units

Parks & Rec

9,789 Households

Socioeconomic Traits

More than half of the population is college educated. This is a financially shrewd market with a diverse workforce.

Household Types

Married couples, approaching retirement age.

Typical Housing

Single Family

Fresh Ambitions

8.097 Households

Socioeconomic Traits

Nearly one in four is foreign-born. Supporting large families, many earners will take on overtime work when possible.

Household Types

More single-parent than married-couple families.

Typical Housing

Multi-unit Rentals; Single Family

ANNUAL HOUSEHOLD SPENDING

\$2,688 Eating

Out

\$1,643

Services

Apparel &

\$5,064

Groceries

\$193

Computer & Hardware

Health Care

\$5,028



15 STATE ROAD | DARTMOUTH, MA 02747

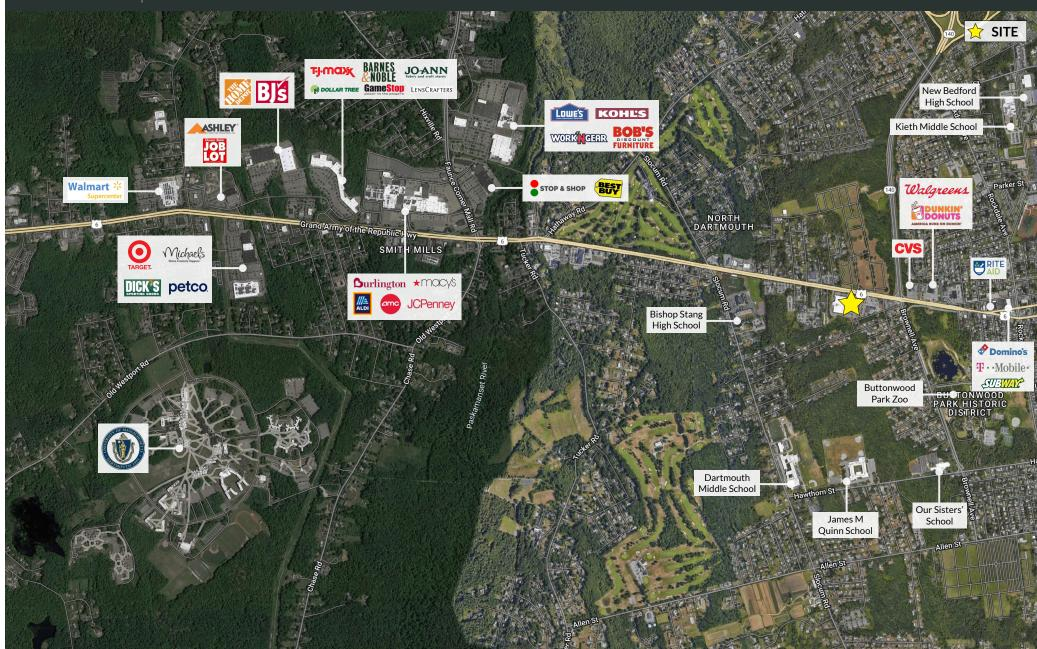




CHARTER REALTY

Information contained in this document has been reviewed and approved by Charter Realty; however, errors sometimes occur. Charter disclaims any warranty of any kind, expressed or implied, as to any matter whatsoever relating to this service. In no event shall Charter be liable for any indirect, special, incidental or consequential damages arising out of any use of or reliance on any content or materials contained herein.

15 STATE ROAD | DARTMOUTH, MA 02747





Information contained in this document has been reviewed and approved by Charter Realty; however, errors sometimes occur. Charter disclaims any warranty of any kind, expressed or implied, as to any matter whatsoever relating to this service. In no event shall Charter be liable for any indirect, special, incidental or consequential damages arising out of any use of or reliance on any content or materials contained herein.

15 STATE ROAD | DARTMOUTH, MA 02747

















CHARTER REALTY