NWC OF DOWNING DRIVE & SAW MILL RIVER ROAD YORKTOWN HEIGHTS, NY 10598

GROUND LEASE OR BUILD TO SUIT WITH DRIVE THRU



FOR MORE INFORMATION CONTACT:

PETER H. LEVINE 203.683.1567 Peter@CharterRealty.com

PROPERTY INFORMATION

CHASEO citibank

- 1.68 Acres, approximately 50% developable.

AREA TENANTS

Uncle Giuseppe's TJ. MOX ACME CVS

WELLS FARGO

- Site had previously been approved for a 3,848 SF Bank with a Drive Thru.
- Inclusive C-3 Zoning allows a wide range of commercial uses, including food & medical.
- Shared intersection with the main entrance to the Yorktown Green Shopping Center, anchored by a newly opened, approximately 50,000 SF Uncle Giuseppe's Marketplace.
- Retail hub serving a large, affluent demographic, with easy access from the Taconic State Parkway.

SPACE DETAILS

- Available for Ground Lease or Build to Suit. with the ability to have a Drive Thru.

AREA DEMOGRAPHICS

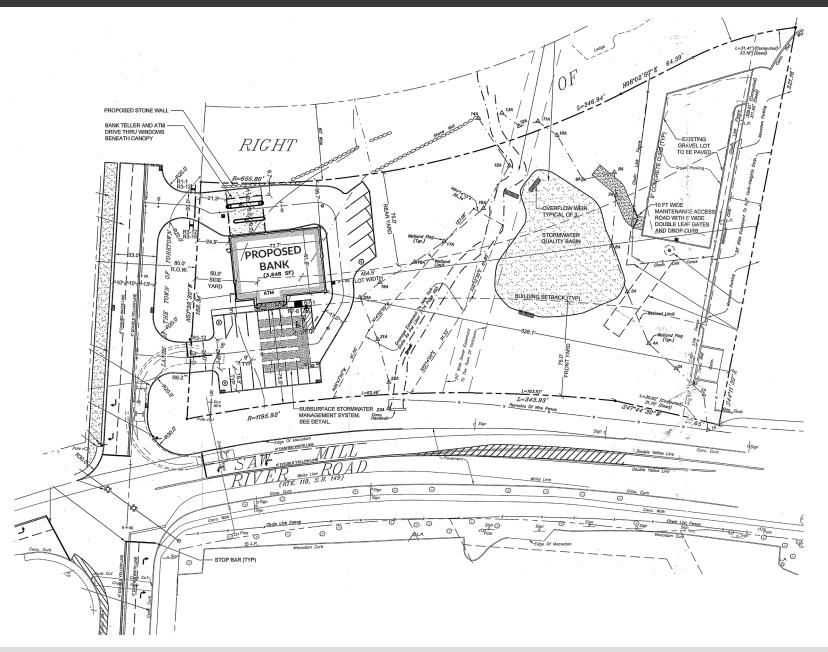
2025 DEMOGRAPHICS	1 MILE	3 MILE	5 MILE
POPULATION	4,824	21,761	57,691
MEDIAN HH INC	\$159,136	\$187,615	\$174,032
AVERAGE HH INC	\$199,520	\$246,615	\$229,027



www.CharterRealty.com

NWC OF DOWNING DRIVE & SAW MILL RIVER ROAD YORKTOWN HEIGHTS, NY 10598

PREVIOUSLY APPROVED SITE PLAN -3,848 SF BANK WITH DRIVE THRU





CHARTER REALTY

NWC OF DOWNING DRIVE & SAW MILL RIVER ROAD YORKTOWN HEIGHTS, NY 10598

TRADE AREA DEMOGRAPHICS

<u>1 MILE RADIUS:</u>



Total Population: **4,824** Households: **1,819** Daytime Population: **6,469** Median Age: **44.8**

<u>3 MILE RADIUS:</u>



Total Population: **21,761** Households: **7,473** Daytime Population: **13,687** Median Age: **44.8**





Total Population: **57,691** Households: **20,829** Daytime Population: **36,374** Median Age: **45.9**

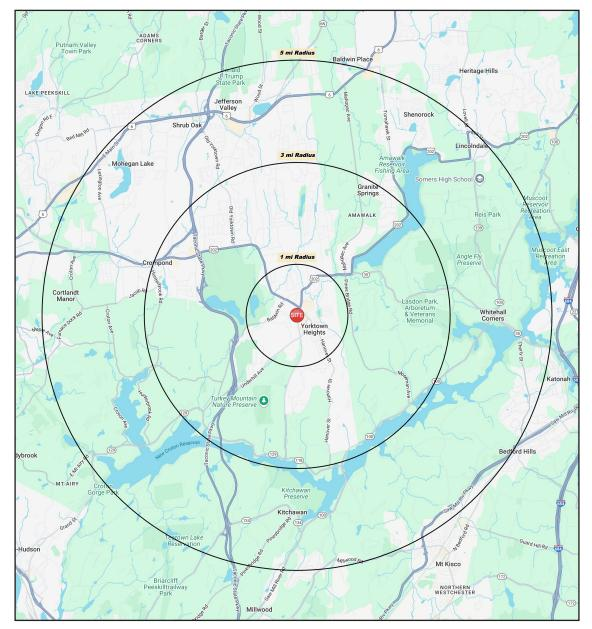


Average Household Income: **\$199,520** Median Household Income: **\$159,136**



Average Household Income: **\$246,615** Median Household Income: **\$187,615**

Average Household Income: **\$229,027** Median Household Income: **\$174,032**





CHARTER REALTY

NWC OF DOWNING DRIVE & SAW MILL RIVER ROAD YORKTOWN HEIGHTS, NY10598

10 MINUTE DRIVE TIME

	KEY FACTS								
Takanana Laka Angel Laka Ang			3		47.0				
			Po	opulation	Median Age				
			\$1	50,542	26,763				
			Median H	ousehold Ind	come	Daytime Population			
			TAPESTRY SEGMENTS						
	Kitikuman	Bedford Mills 2	Savvy Subu 4,225 Hou		Top Tier 2,325 Households		onal Pride		
ecoporation Grotonicon- Euclason		Xisco Basilord 12	Socioeconor	nic Traits	Socioeconomic Traits	Socioecor	nomic Traits		
Territoria Percessia Percessia Locals Cossining	Milliocod III Wostshoetter	12 Washingted and Sensitivity	Residents are we well read, and we Families include e Higher labor force rate at 6	ll capitalized. mpty nesters. e participation	Highly educated, successful consumer market: more than one in three residents has a postgraduate degree. Annually, they earn more than three times the US median household income	the science, t or finance fiel household inco than twice	ghly qualified in technology, law, ds; Their annual ome runs at more the US level.		
			Household Types		Household Types	Household Types			
RETAIL SALES	TOTAL EDUCATION OWNER OCCUPIED RETAIL SALES HOME VALUE		Married couples with no children or older children; average household size is 2.85.		Married couples without children or married couples with older children.	Families are mostly married couples (almost 80% of households), and nearly half			
Includes F&B	Includes F&B Bachelor's Degree Average or Higher		Typical Housing		Typical Housing		of these families have kids.		
•		•	Single Family		Single Family	Typical Housing Single Family			
İİ İ				ANNUAL HOUSEHOLD SPENDING					
—			\$6,698	\$3,98	5 \$12,241	\$464	\$13,592		
\$465,347,480	60%	\$594,919	Eating Out	Apparel & Services		Computer & Hardware	Health Care		



CHARTER REALTY

NWC OF DOWNING DRIVE & SAW MILL RIVER ROAD YORKTOWN HEIGHTS, NY10598

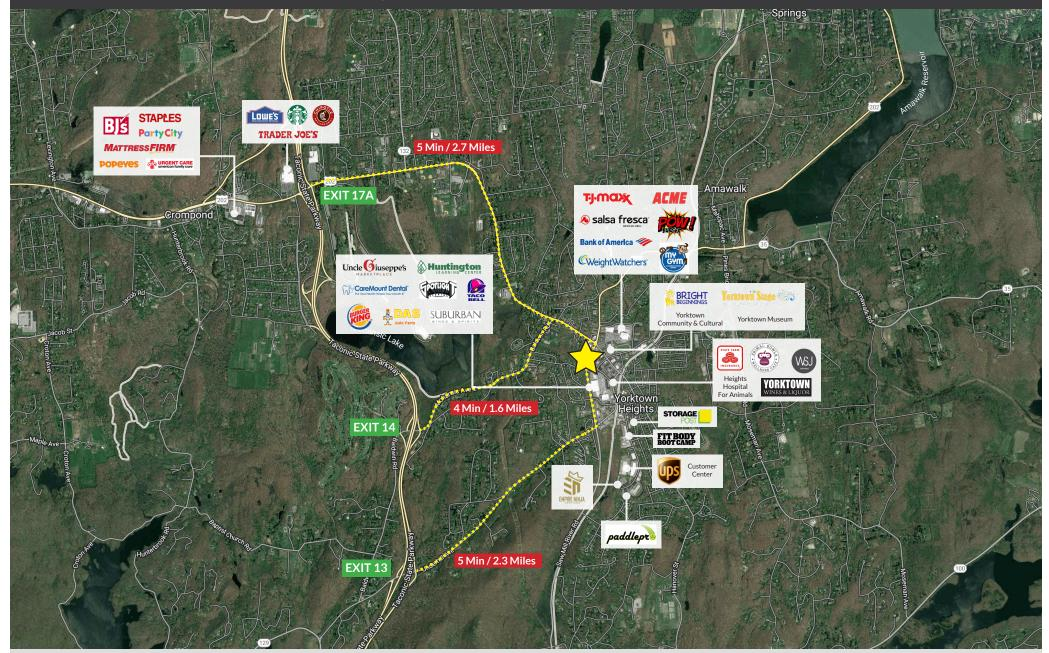
SHARED INTERSECTION WITH THE MAIN ENTRANCE TO THE YORKTOWN GREEN SHOPPING CENTER





CHARTER REALTY

NWC OF DOWNING DRIVE & SAW MILL RIVER ROAD YORKTOWN HEIGHTS, NY 10598





CHARTER REALTY