NWC OF DOWNING DRIVE & SAW MILL RIVER ROAD VORKTOWN HEIGHTS, NY10598

GROUND LEASE OR BUILD TO SUIT WITH DRIVE THRU



FOR MORE INFORMATION CONTACT:

PETER H. LEVINE 203.683.1567 Peter@CharterRealty.com

PROPERTY INFORMATION

CHASEO citibank

AREA TENANTS

Uncle Giuseppe's TJ. MOX ACME CVS

WELLS FARGO

- 1.68 Acres, approximately 50% developable.
- Site had previously been approved for a 3,848 SF Bank with a Drive Thru.
- Inclusive C-3 Zoning allows a wide range of commercial uses, including food & medical.
- Shared intersection with the main entrance to the Yorktown Green Shopping Center, anchored by a newly opened, approximately 50,000 SF Uncle Giuseppe's Marketplace.
- Retail hub serving a large, affluent demographic, with easy access from the Taconic State Parkway.

SPACE DETAILS

- Available for Ground Lease or Build to Suit, with the ability to have a Drive Thru.

AREA DEMOGRAPHICS

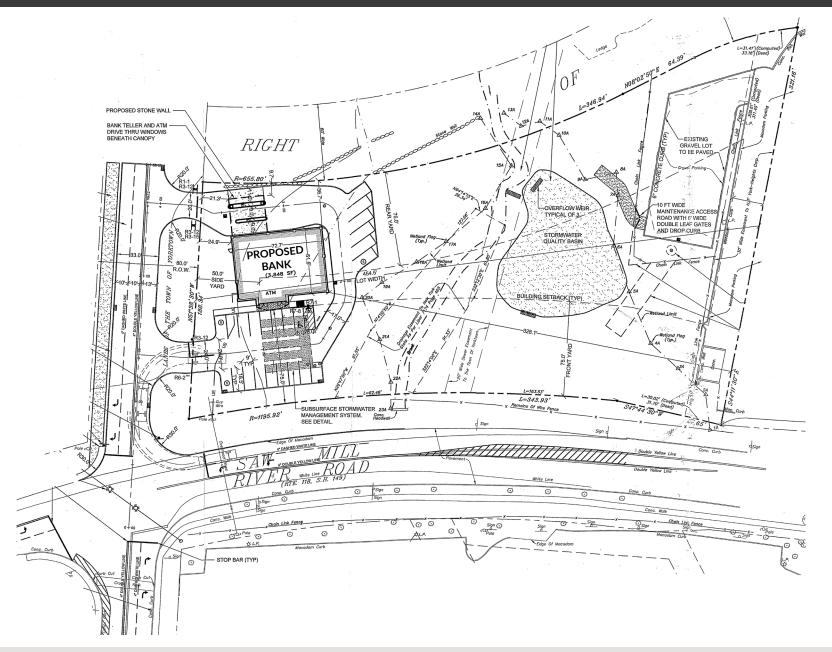
2023 DEMOGRAPHICS	1 MILE	3 MILE	5 MILE
POPULATION	4,947	23,087	60,132
MEDIAN HH INC	\$132,339	\$179,439	\$170,469
AVERAGE HH INC	\$159,328	\$233,589	\$215,844



www.CharterRealty.com

NWC OF DOWNING DRIVE & SAW MILL RIVER ROAD YORKTOWN HEIGHTS, NY 10598

PREVIOUSLY APPROVED SITE PLAN -3,848 SF BANK WITH DRIVE THRU





CHARTER REALTY

NWC OF DOWNING DRIVE & SAW MILL RIVER ROAD YORKTOWN HEIGHTS, NY 10598

TRADE AREA DEMOGRAPHICS

<u>1 MILE RADIUS:</u>



Total Population: **4,947** Households: **1,855** Daytime Population: **6,740** Median Age: **44.7**

<u>3 MILE RADIUS:</u>



Total Population: **23,087** Households: **7,801** Daytime Population: **14,703** Median Age: **43.8**





Total Population: **60,132** Households: **21,132** Daytime Population: **36,095** Median Age: **44.0**

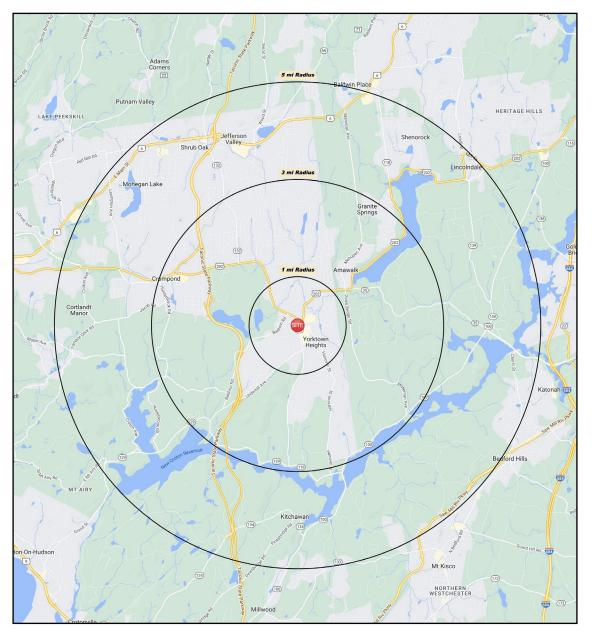


Average Household Income: **\$159,328** Median Household Income: **\$132,339**



Average Household Income: **\$233,589** Median Household Income: **\$179,439**

Average Household Income: **\$215,844** Median Household Income: **\$170,469**

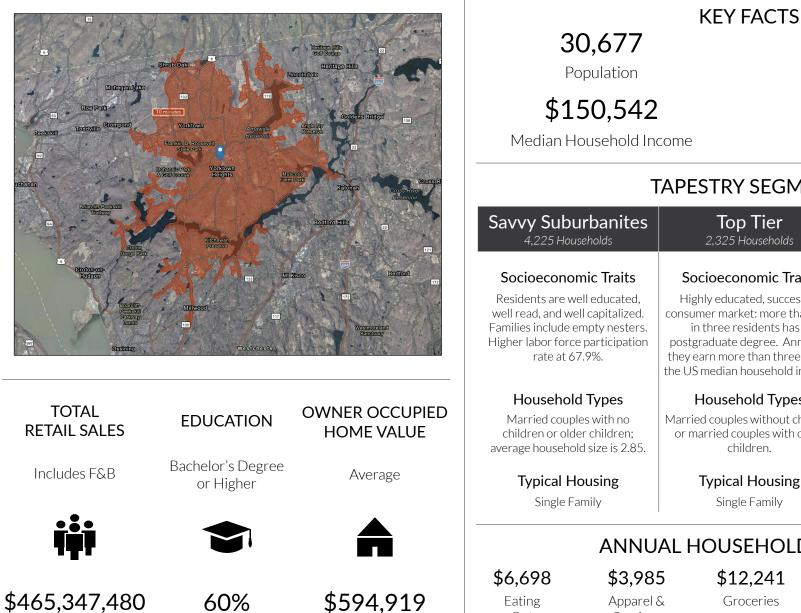




CHARTER REALTY

NWC OF DOWNING DRIVE & SAW MILL RIVER ROAD YORKTOWN HEIGHTS, NY 10598

10 MINUTE DRIVE TIME



47.0 Median Age

26,763

Daytime Population

TAPESTRY SEGMENTS

Reservoir							
stand kills		Savvy Suburbanites 4,225 Households			Professional Pride 1,592 Households		
Bodford	Socioeconomic Traits		Socioeconomic 7	Traits Socioe	Socioeconomic Traits		
D2 Westmortinal Smalanny	Residents are well educated, well read, and well capitalized. Families include empty nesters. Higher labor force participation rate at 67.9%.		Highly educated, suce consumer market: more in three residents h postgraduate degree. A they earn more than the the US median househol	than one the scien or finance Annually, household ree times than tw	Residents highly qualified in the science, technology, law, or finance fields; Their annual household income runs at more than twice the US level.		
	Household Types		Household Typ	bes Hou	Household Types		
VNER OCCUPIED HOME VALUE	Married couples with no children or older children; average household size is 2.85.		Married couples withou or married couples wit children.	th older couple househo			
Average	Typical Ho	Typical Housing		ng Tvp	Typical Housing		
	Single Family		Single Family		Single Family		
	ANNUAL HOUSEHOLD SPENDING						
	\$6,698	\$3,98	5 \$12,241	\$464	\$13,592		
\$594,919	Eating Out	Apparel Services		Computer & Hardware	Health Care		



CHARTER REALTY

60%

NWC OF DOWNING DRIVE & SAW MILL RIVER ROAD YORKTOWN HEIGHTS, NY10598

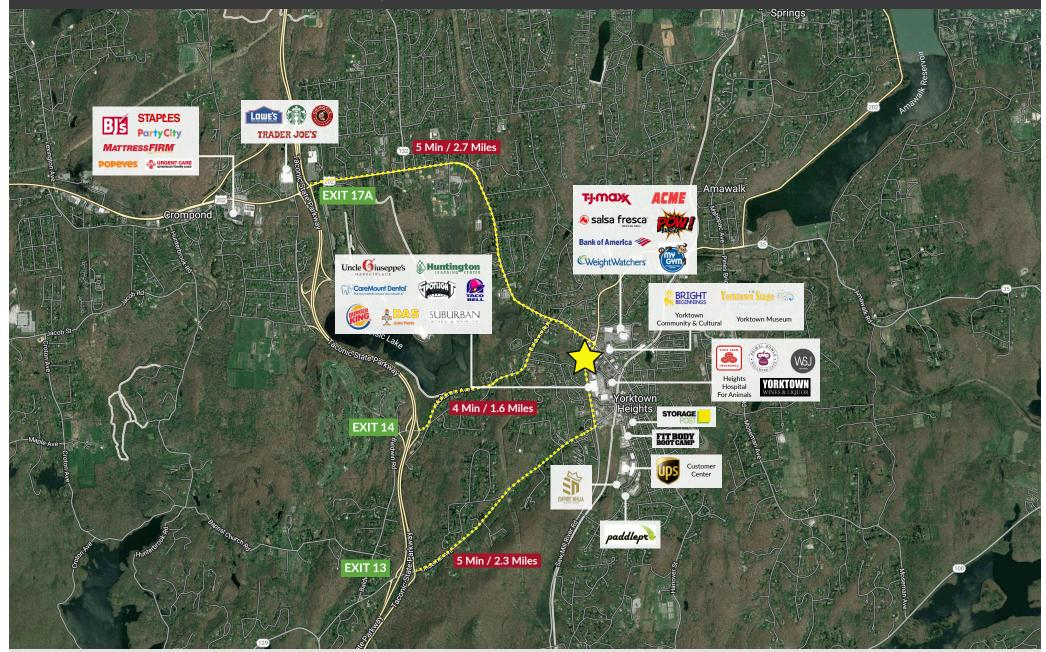
SHARED INTERSECTION WITH THE MAIN ENTRANCE TO THE YORKTOWN GREEN SHOPPING CENTER





CHARTER REALTY

NWC OF DOWNING DRIVE & SAW MILL RIVER ROAD YORKTOWN HEIGHTS, NY 10598





CHARTER REALTY